PLAT OF EASEMENT

FOR PUBLIC ROADWAY PUBLIC UTILITIES TO THE VILLAGE OF ROMEOVILLE, ILLINOIS

0f

Easement For Public Roadway:

That part of the Southeast Quarter of Section 17, Township 36 North, Range 10 East of the Third Principal Meridian, in Will County, Illinois described as follows:

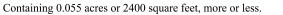
Commencing at the southwest corner of the Southeast Quarter of said Section 17; thence North 01 degrees 29 minutes 16 seconds West 2638.88 feet to the northwest corner of the Southeast Quarter of said Section 17 and the Point of Beginning; thence North 87 degrees 58 minutes 24 seconds East, along the north line of the Southeast Quarter of said Section 17, a distance of 40.00 feet, to the east line of the West 40.00 feet of the Southeast Quarter of said Section 17; thence South 01 degrees 29 minutes 16 seconds East, along the east line of the west 40.00 feet of the Southeast Quarter of said Section 17, a distance of 120.00 feet; thence North 19 degrees 58 minutes 36 seconds West 126.13 feet to the Point of Beginning.

Easement Provisions For Public Roadway and Private Roadway:

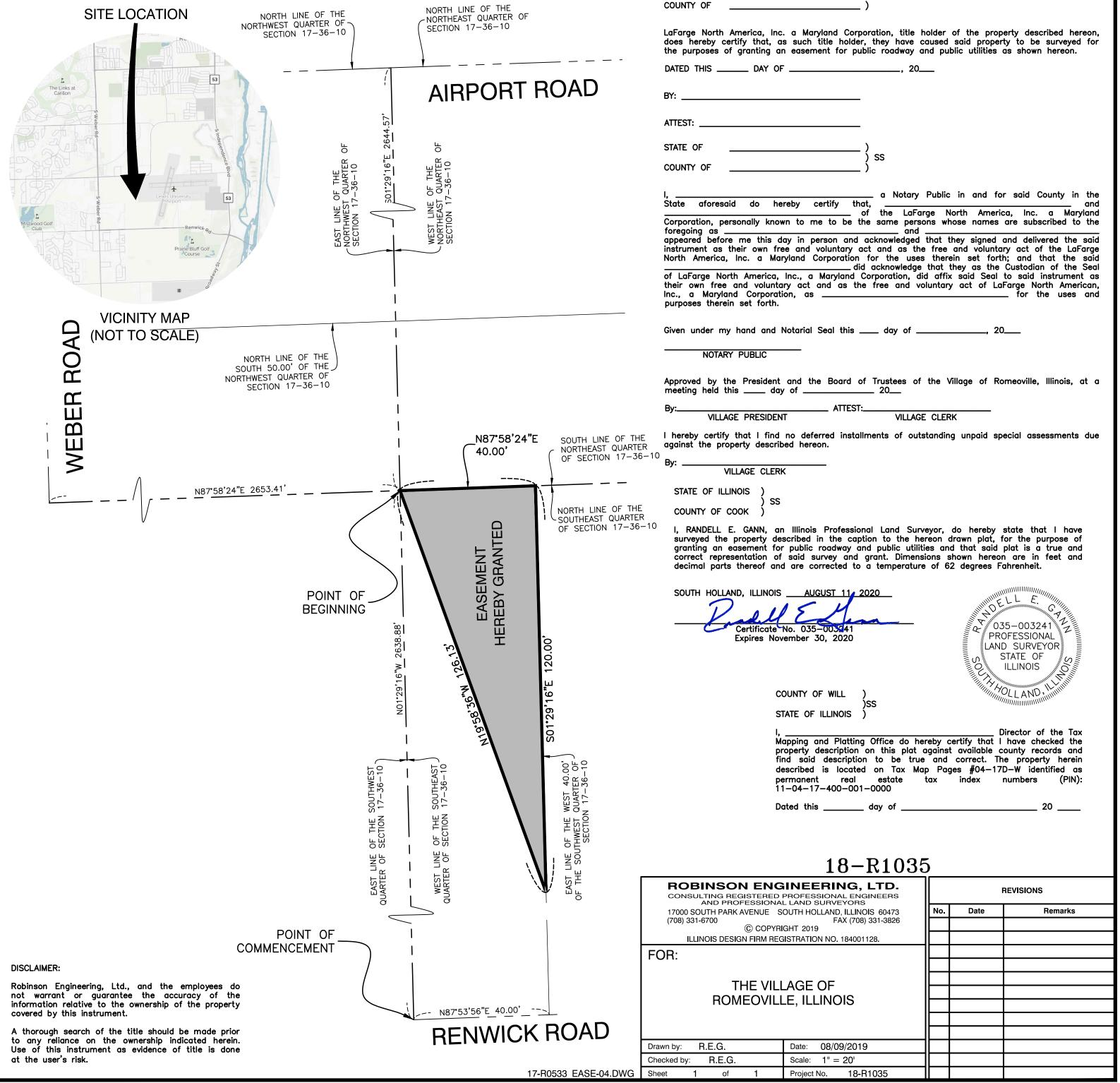
An easement is reserved and granted for public and private roadway to the Village of Romeoville, Illinois, their successors and assignes and assignees for the perpetual right, privilege and authority for ingress, egress and access along the surface of the property shown on the plat marked "EASEMENT HEREBY GRANTED". The right is also granted to cut down, trim, or remove any trees, shrubs, or other plants and roots on the property shown on the plat marked "EASEMENT HEREBY GRANTED" and that interfere with said ingress, egress and access. No permanent structures shall be placed on the property shown on the plat marked "EASEMENT HEREBY GRANTED" after the recordation of this document, but the same area may be used by LaFarge North America, Inc. a Maryland Corporation, for purposes that do not then or later interfere with said ingress, egress and access.

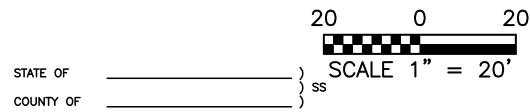
Easement Provisions For Public Utilities:

An easement for public utilities is reserved and granted to the Village of Romeoville, Illinois and to those those public utilities operating under franchise from the Village of Romeoville, Illinois including but not limited to Commonwealth Edison, Nicor, A.T. & T. Broadband and their respective successors and assigns under, across, and along the surface of the property shown on the plat marked "EASEMENT HEREBY GRANTED" for the perpetual right, privilege, and authority to construct, reconstruct, repair, inspect, maintain, and operate various utility transmission and distribution systems under, across, and along the surface of the property shown on the plat marked "EASEMENT HEREBY GRANTED". There is to be no option for the installation of any overhead utility lines, poles, towers, lighting, signs or other above grade structures without the prior review and approval by a separate FAA study. This, together with right of access across the property for necessary employees and equipment to do any of the aforementioned operations. The right is also granted to cut down, trim, or remove any trees, shrubs, or other plants and roots on the property shown on the plat marked "EASEMENT HEREBY GRANTED" and that interfere with the operation of the aforementioned utilities. No permanent structures shall be placed on the property shown on the plat marked "EASEMENT HEREBY GRANTED" after the recordation of this document, but the same area may be used by LaFarge North America, a Maryland Corporation, for purposes that do not then or later interfere with the operations of the aforementioned utilities.



Affects PIN 11-04-17-400-001-0000





DATED THIS DAY OF	, 20
BY:	-
ATTEST:	-
STATE OF	_))
COUNTY OF	_)
l, State aforesaid do hereby certify ti	a Notary Public in and for said County in the nat, and of the LaFarge North America, Inc. a Maryland
Corporation, personally known to me to be	the same persons whose names are subscribed to the
appeared before me this day in person and instrument as their own free and voluntary North America, Inc. a Maryland Corporation	l acknowledged that they signed and delivered the said act and as the free and voluntary act of the LaFarge n for the uses therein set forth; and that the said lid acknowledge that they as the Custodian of the Sea
of LaFarge North America, Inc., a Maryland	Corporation, did affix said Seal to said instrument as he free and voluntary act of LaFarge North American